s james debard architects s 1840 long point drive s bloomfield hills s michigan s 48302 s

## March 15, 2001

## Preliminary Cost Estimate Upper Long Lake Estates Lot "C" Boat Launch

:

;

# ITEM

	Grading:	\$18,000.00
截	Paving:	\$7,000.00
ø	Seawall & Launch Pad:	\$35,000.00
a	Decks:	\$20,000.00
22	Retaining Walls:	\$8,000.00
<b>1</b>	Landscape & Irrigation Allowance:	\$20,000.00
飌	Stone:	\$1,000.00
题	Engineering:	\$5,000.00
E	Lighting Allowance:	\$4,000.00
12	Sub Total:	\$118,000.00
<b>1</b> 1	10% Contingency:	\$11,800.00
83	Sub Total:	\$129,800.00
8	Dredging Allowance:	\$20,000.00
8	Total:	\$149,800.00
鰄	+ Move Detroit Edison Pole:	+ \$ ??????

# UPPER LONG LAKE - LAKE BOARD (S.A.D. 288) PUBLIC HEARING: CONFIRMATION OF ASSESSMENT ROLL APRIL 30, 2001 Page 1

**PRESENT:** David Payne, Township Supervisor; Wilma Cotton, Township Clerk; Jeffrey Holler, Drain Commission; Ron Cousineau, Resident Representative

ABSENT: Dina Klemans, Department of Environmental Quality, Shelly Goodman Taub, County Commissioner

David Payne called the Public Hearing to order at the Bloomfield Township Hall, 4200 Telegraph Road, stating the purpose of the hearing was to review and confirm the weed harvest assessment roll for Upper Long Lake.

Residents were notified of the meeting by first class mail. Twelve residents were present with questions regarding the overall quality of the lake such as how edible are the fish in the lake and e-coli levels in the water. Ron Cousineau stated that West Bloomfield has an environmental department who study and test the lake, also Bloomfield Township Water and Sewer Department is facilitating water quality testing through the 9 Lake Forest Lake Outlet Watershed (F.L.O.W.) project. Ron Cousineau has kits available to test for e-coli.

Ron Cousineau reviewed the budget and the amount of the assessments. The 2001 budget will be increased \$31,294.60 over the \$49,000.00 assessment in 2000 for two years. The scope of the weed-harvesting program will be increased to include Improvements/Repairs to the harvesting/boat launch site to improve the current ramp for boat launch capability and add a permanent and separate site for harvesting, also included are a new seawall, retaining wall repairs, boardwalk, light fixtures and landscaping. This will ensure that there is a long-term capability to allow simultaneous boat launching and harvesting. The full assessment will be \$398.50 and partial \$99.60. Due date will be June 1, 2001. These rates will be in place for 2 years to pay for the work as outlined. Victor International is contributing \$80,000; to the project for their use of the Boat launch

Page 2 UPPER LONG LAKE - LAKE BOARD S.A.D. 288 PUBLIC HEARING: CONFIRMATION OF ASSESSMENT ROLL APRIL 30, 2001

facility for certain Heron Bay and Turtle Lake residents, and to ensure that Upper Long Lake has the continued capability to conduct harvesting.

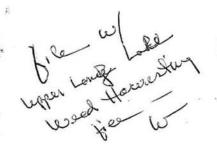
**MOTION WAS MADE** by Holler, supported by Cousineau and unanimously approved to confirm the special assessment roll as prepared for the weed control program in Upper Long Lake.

Made and passed the 1<sup>st</sup> day of April, 2001, by the Upper Long Lake-Lake Board.

**MOTION WAS MADE BY PAYNE**, supported by Cousineau and unanimously approved to close the Public Hearing.

Meeting adjourned at 5:00 P.M.

## WILMA S. COTTON RECORDING SECRETARY



# State of Michigan Department of Environmental Quality

Land and Water Management Division SE MI District 38980 Seven Mile Rd Livonia MI, 48152 734-953-8905

File No. 01-63-0431-P/01-63-0001-M

# PUBLIC NOTICE

Date: December 19, 2001

Michael Scheid, 2581 McClintock Road, Bloomfield Hills, Michigan, 48302, has applied to this office for a permit under authority of Part 301, Inland Lakes and Streams, of the Natural Resources and Environmental Protection Act, 1994 PA 451, as amended. The applicant proposes to construct a 275 feet long interlocking sheet steel sea wall directly in front of an existing sea wall and backfill with approximately 30 cubic yards of commercial fill, replace six 2 foot by 20 foot existing docks with the same, add a 30 foot long dock extension to the end of the existing main dock with a 12 foot by 12 foot platform, construct two new 10 foot by 15 foot concrete boat ramps on Upper Long Lake for the purpose of upgrading failing structures. A Marina Operating Permit has also been requested to operate a facility with 12 boat slips, 12 parking spaces, and 2 boat ramps. The project is located in T2N, R10E, Section 7, Bloomfield Township, Oakland County, Michigan, in accordance with plans attached to this notice.

#### THIS NOTICE IS NOT A PERMIT

When an application is received for a permit to authorize work in or over inland waters of the State of Michigan, pursuant to PART 301, INLAND LAKES AND STREAMS, OF THE NATURAL RESOURCES AND ENVIRONMENTAL PROTECTION ACT, 1994 PA 451, AS AMENDED, provides that the department shall submit copies for review to the director of public health, the city, village or township, and the county where the project is to be located, the local soil conservation district, the local watershed council organized under Part 311, if any, the local port commission, if any. Additionally, notification is provided to certain persons as provided by statute or determined by the department.

Those persons wishing to make comments on the proposed project shall furnish this office with their comments in writing no later than 20 days from the date of submission for review of this notice. Unless a written request is filed with the department within 20 days after the submission of this notice, the department may grant the application without a public hearing. The determination as to whether a permit will be issued or a public hearing held will be based on an evaluation of all relevant factors including the effect of the proposed work on the public trust or interest, including navigation, fish and wildlife, pollution, and the general public interest. Written comments on these factors will be made part of the file and will be considered in determining if it is in the public interest to grant a permit. Objections must be factual and specific and fully describe the reasons upon which any objection is founded.

cc: DNR, Natural Heritage DNR, Wildlife-Livonia Oakland Co. Clerk Oakland Co. Drain Comm. MUCC Michael Scheid, applicant LWMD, Marinas Mr. Prasard DNR, Fisheries-Livonia Oakland Co. Health Dept. Bloomfield Township Clerk Oakland Soil Conservation Dist. History Division Maritime Marine Construction Inc. Roger Cobb Upper Long Lake Estates Corporation

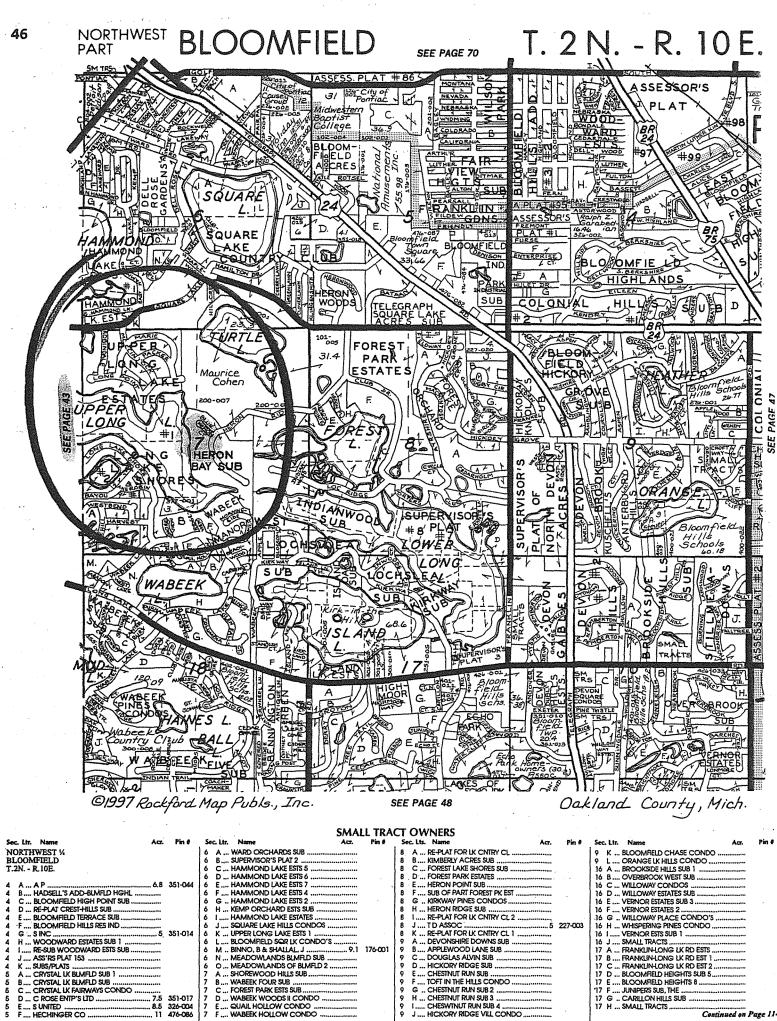
US'Army Corps of Engineers (USACE)		······································			
Previous USACE Permit or File Number	•	•	Land an	Water Management Division,	MDEQ File Number
Ш S	Per FEC	EIVED	01	6534.	VI-AGENCY USE
USACE File Number	BEC NOV (	and is the first first	Marina C	perating Permit Number	NC
, S , S , S , S , S , S , S , S , S , S	₩ NOV (	7 2001	0	1-63-00	VIAN Z
GE	Ö	1 2001	Fee rece	ived \$	ISE SE
	ENVIRONME	NTAL QUALIT	Y	500.00	
Print in black or blue lnk and complete all items in Sec	ctions 1 through 9 a	nd those items	In Sections 10 through	ough 21 that apply to you	r proposed project.
PROJECT LOCATION INFORMATION				111 J m	
Refer to your properly's legal description for the Township	, Range, and Sectior				
Address Lot 64		Township Nan Bloomfie		1	Range(s) Section(s) 10E 7
City/Village County(ies)			dentification Number		······································
Bloomfield Hills Oakland Project Name of		Subdivision/PI		Lot Number	Private
Walerbody Upper Long Lake Job Number Sc	cheid	SUDUIVISION	al	. 64	Claim
	overnment	industrial			multi-family
(check all that apply) building addilion inew build other (explain)	ding or structure	L) building rei	novation or restoration	n iver restoration	single-family
The proposed project is on, within, or involves (check all that	it apply)	legally establis	hed Counly Drain (d	ale established	)
a stream a pond (less than 5 acres)			Section 10 Waters	a natural river	
a river a channel/canal			h risk erosion area		a structure removal
a dilch or drain an inland lake (more than 5 a		i designated crit			a utility crossing
a floodway area     a 100-year floodplain       DESCRIBE PROPOSED PROJECT AND ASSOCIATED f			vironmental area	500 feet of an existin	ng waterbody
<ul> <li>Allach separate sheets, as needed, including necessary dr</li> </ul>	awings, sketches, or	plans.	TION SEQUENCE F		
Approximately 275 l.ft. of steel			a to be ins	talled directly	in front of
old wall, haul in approx. 30.55 cm					
12' x 12' deck & 12 piling for 6	- new docks	in place	of existing	g. 2 - new 10';	<u>x 15' boat</u>
launches te be installed in place	of existing	т			
			ويرا الماجية الشارينية المؤوالة الشرير كالشعار والشياب فيراك فيرارك الترفير كالشور		
APPLICANT, AGENT/CONTRACTOR, AND PROPERTY	OWNER INFORMAT	ÍON	stake the politiku		ан, сан Марилан, стану на соло со бана со
<ul> <li>The applicant can be either the property owner or the person</li> </ul>	OWNER INFORMAT	ÍON roposes to unde		agent/contractor to act on th	heir behalf.
<ul> <li>The applicant can be either the property owner or the perso</li> <li>If the applicant is a corporation, both the corporation and it's</li> <li>Applicant</li> </ul>	OWNER INFORMAT on or company that p s owner must provide	ION roposes to unde a written docur Agent/Contract	ment authorizing the or	· · · ·	
<ul> <li>The applicant can be either the property owner or the perso</li> <li>If the applicant is a corporation, both the corporation and it's</li> </ul>	OWNER INFORMAT on or company that p s owner must provide	ION roposes to unde a written docur Agent/Contract	ment authorizing the or	· · · ·	
<ul> <li>The applicant can be either the property owner or the perso</li> <li>If the applicant is a corporation, both the corporation and it's</li> <li>Applicant</li> </ul>	OWNER INFORMAT on or company that p s owner must provide Assoc. Pres	ION roposes to unde a written docur Agent/Contract (Irm name and	ment authorizing the or	aritime Marine (	
The applicant can be either the property owner or the perso     If the applicant is a corporation, both the corporation and it's     Applicant     (individual or corporate name) Michael Scheid (     2581 Marchight and	OWNER INFORMAT on or company that p s owner must provide Assoc. Pres	ION roposes to unde a written docur Agent/Contract (firm name and Address	nent authorizing the or contact person Ma	aritime Marine (	Const. Inc.
The applicant can be either the property owner or the person     If the applicant is a corporation, both the corporation and it's     Applicant     (individual or corporate name) Michael Scheid (     Mailing Address 2581 McClintock rd., gained	OWNER INFORMAT on or company that p s owner must provide Assoc. Pres 48302-5215	ION roposes to unde a written docur Agent/Contract (firm name and Address City St.	nent authorizing the or contact person Ma 6820 Serenit Clair	aritime Marine ( ty Ln.	Const. Inc. ode 48079
The applicant can be either the property owner or the person     If the applicant is a corporation, both the corporation and it's     Applicant     (individual or corporate name) Michael Scheid (     Mailing Address 2581. McClintock rd.,      City Bloomfield Hills State Mi-Zip Code     Daytime Telephone Number with Area Code 248-443-     Fax 248-443-9001 E-mail	OWNER INFORMAT on or company that p s owner must provide ASSOC. Pres 48302-5217 9000	ION roposes to unde a written docur Agent/Contract (firm name and Address City St. Daytime Telept Fax 810-36	nent authorizing the or contact person Ma 6820 Serenit Clair none Number with Ar 7-7788 E-ma	aritime Marine ( cy Ln. State Mizip Ca ea Code810-949-45( ail	Const. Inc. ode 48079
The applicant can be either the property owner or the person     If the applicant is a corporation, both the corporation and it's     Applicant     (individual or corporate name) Michael Scheid (     Mailing Address 2581. McClintock rd.,      City Bloomfield Hills State Mi.Zip Code     Daytime Telephone Number with Area Code 248-443-     Fax 248-443-9001 E-mail     Is the applicant the sole owner of all property on which this pro-	OWNER INFORMAT on or company that p s owner must provide ASSOC. Pres 48302-5215 9000	ION roposes to under a written docur Agent/Contract (firm name and Address City St. Daytime Telept Fax 810-36 cted and all prop	nent authorizing the or contact person Ma 6820 Serenit Clair none Number with Ar 7-7788 E-ma nerty involved or impa	aritime Marine ( Ly Ln. State Mi Zip Ca ea Code810-949-45( ail acted by this project? X No	Const. Inc. ode 48079 00
The applicant can be either the property owner or the personal of the applicant is a corporation, both the corporation and it's Applicant (individual or corporate name) Michael Scheid ( Mailing Address 2581 McClintock rd., and Clintock rd.,	OWNER INFORMAT on or company that p s owner must provide ASSOC. Pres 48302-5215 9000 pject is to be construe g the agent/contracted	ION roposes to under a written docur Agent/Contract (firm name and Address City St. Daytime Teleph Fax 810-36 cted and all proporto act on his co	nent authorizing the or contact person Ma 6820 Serenit Clair none Number with Ar 7-7788 E-ma nerty involved or impa	aritime Marine ( Ly Ln. State Mi Zip Ca ea Code810-949-45( ail acted by this project? X No	Const. Inc. ode 48079 00
The applicant can be either the property owner or the person     If the applicant is a corporation, both the corporation and it's     Applicant     (individual or corporate name) Michael Scheid (     Mailing Address 2581 McClintock rd     City Bloomfield Hills State Mi.Zip Code     Daytime Telephone Number with Area Code 248-443-     Fax 248-443-9001 E-mail     Is the applicant the sole owner of all property on which this pro     (If No, provide a letter signed by the property owner authorizin     owners, please attach all property owners' names, mailing add	OWNER INFORMAT on or company that p s owner must provide ASSOC. Pres 48302-5215 9000 pject is to be construct g the agent/contracted dresses, and telepho	ION roposes to under a written docur Agent/Contract (firm name and Address City St. Daytime Telept Fax 810-36 cted and all proporto act on his on ne numbers.)	nent authorizing the or contact person Ma 6820 Serenit Clair none Number with Ar 7-7788 E-ma rerty involved or impa r her behalf or a cop	aritime Marine ( Ly Ln. State Mi Zip Ca ea Code810-949-45( ail acted by this project? X No y of easements or right-of-w	Const. Inc. ode 48079 00 0    Yes vays. If multiple
The applicant can be either the property owner or the personant in the applicant is a corporation, both the corporation and it's Applicant (individual or corporate name) Michael Scheid (     Mailing Address 2581. McClintock rd.,      City Bloomfield Hills State Mi.Zip Code Daytime Telephone Number with Area Code 248-443-     Fax 248-443-9001 E-mail     Is the applicant the sole owner of all property on which this pro (If No, provide a letter signed by the property owner authorizin owners, please attach all property owners' names, mailing address (If different from applicant) Michael Scheid (Asplice Scheid) (If No, Provide a letter signed by the property owner's names, mailing address of the sole owner's names, mailing address of the sole owner's name (If different from applicant) Michael Scheid (Asplice Scheid) (If No, Provide a letter signed by the property owner's names, mailing address of the sole owner's names, mailing address of the sole owner's names, mailing address owner's name (If different from applicant) Michael Scheid (Asplice Scheid) (If Sc	OWNER INFORMAT on or company that p s owner must provide ASSOC. Pres 48302-5215 9000 Dject is to be construct g the agent/contractor dresses, and telepho sociation esident)	ION roposes to unde a written docur Agent/Contract (firm name and Address City St. Daytime Teleph Fax 810–36 cled and all proporto act on his on ne numbers.) Mailing Address 2581 McC.	nent authorizing the or contact person Ma 6820 Serenit Clair none Number with Ar 7-7788 E-ma rerty involved or impa r her behalf or a cop	aritime Marine ( Ly Ln. State Mi Zip Ca ea Code810-949-45( ail acted by this project? X No y of easements or right-of-w Bloomfield Hill	Const. Inc. ode 48079 00 0 [] Yes vays. If multiple Ls mi. 48302
The applicant can be either the property owner or the personal of the applicant is a corporation, both the corporation and it's Applicant (individual or corporate name) Michael Scheid (     Mailing Address 2581. McClintock rd.,      City Bloomfield Hills State Mi.Zip Code Daytime Telephone Number with Area Code 248-443-     Fax 248-443-9001 E-mail     Is the applicant the sole owner of all property on which this pro (If No, provide a letter signed by the property owner authorizin owners, please attach all property owners' names, mailing address (If different from applicant) Michael Scheid (As pr Daytime Telephone Number with Area Code	OWNER INFORMAT on or company that p s owner must provide ASSOC. Pres 48302-5215 9000 Dject is to be construct g the agent/contractor dresses, and telepho sociation esident)	ION roposes to under a written docur Agent/Contract (firm name and Address City St. Daytime Teleph Fax 810-36 cted and all proporto act on his of ne numbers.) Mailing Address 2581 MCC City	nent authorizing the or contact person Ma 6820 Serenit Clair none Number with Ar 7–7788 E-ma perty involved or impa or her behalf or a cop lintock rd.	aritime Marine ( Ly Ln. State Mi Zip Ca ea Code810-949-45( ail acted by this project? (A No y of easements or right-of-w Bloomfield Hill State	Const. Inc. ode 48079 00 0 [] Yes vays. If multiple 1.s mi. 48302 Zip Code
The applicant can be either the property owner or the personal in the applicant is a corporation, both the corporation and it's Applicant (individual or corporate name) Michael Scheid (     Mailing Address 2581. McClintock rd.,      City Bloomfield Hills State Mi.Zip Code Daytime Telephone Number with Area Code 248–443–     Fax 248–443–9001 E-mail     Is the applicant the sole owner of all property on which this pro (If No, provide a letter signed by the property owner authorizin owners, please attach all property owners' names, mailing address (If different from applicant) Michael Scheid (As Daytime Telephone Number with Area Code 248–866–4855 cell     PROPOSED PROJECT PURPOSE, INTENDED USE, AND	OWNER INFORMAT on or company that p s owner must provide ASSOC. Pres 48302-5217 9000 pject is to be construe g the agent/contracted dresses, and telepho esident)	ION roposes to under a written docur Agent/Contract (firm name and Address City St. Daytime Teleph Fax 810–36 cted and all proporto act on his of ne numbers.) Mailing Address 2581 MCC City Bloomfie ONSIDERED (A	nent authorizing the or contact person Ma 6820 Serenit Clair none Number with Ar 7–7788 E-ma rerty involved or impa or her behalf or a cop lintock rd. Id Hills	aritime Marine ( State Mi Zip Co ea Code810-949-450 ail acted by this project? X No y of easements or right-of-w Bloomfield Hill State MI. 48302	Const. Inc. ode 48079 00 0 [] Yes vays. If multiple 1.s mi. 48302 Zip Code
<ul> <li>The applicant can be either the property owner or the personance of the applicant is a corporation, both the corporation and it's Applicant (individual or corporate name) Michael Scheid (</li> <li>Mailing Address 2581. McClintock rd., and Clintock rd., and Clintock</li></ul>	OWNER INFORMAT on or company that p s owner must provide ASSOC. Pres 48302-5217 9000 oject is to be construe g the agent/contracted dresses, and telepho esident)	ION roposes to under a written docur Agent/Contract (firm name and Address City St. Daytime Teleph Fax 810–36 cted and all proporto act on his of ne numbers.) Mailing Address 2581 MCC City B1comfie ONSIDERED (A	nent authorizing the or contact person Ma 6820 Serenit Clair none Number with Ar 7–7788 E-ma rerty involved or impa or her behalf or a cop lintock rd. 1d Hills	aritime Marine ( State Mi Zip Co ea Code810-949-45( ail acted by this project? X No y of easements or right-of-w Bloomfield Hill State <u>MI. 48302</u> ets if necessary)	Const. Inc. ode 48079 00 p [] Yes vays. If multiple Ls mi. 48302 Zip Code
<ul> <li>The applicant can be either the property owner or the personance of the applicant is a corporation, both the corporation and it's Applicant (individual or corporate name) Michael Scheid (</li> <li>Mailing Address 2581. McClintock rd., and Clintock rd., and Clintock</li></ul>	OWNER INFORMAT on or company that p s owner must provide ASSOC. Pres 48302-5217 9000 oject is to be construe g the agent/contracted dresses, and telepho sociation esident)	ION roposes to under a written docur Agent/Contract (firm name and Address City St. Daytime Teleph Fax 810–36 cted and all proporto act on his of ne numbers.) Mailing Address 2581 MCC City Bloomfie ONSIDERED (A duse. pacts. Include f	nent authorizing the or contact person Ma 6820 Serenit Clair none Number with Ar 7–7788 E-ma rerty involved or impa or her behalf or a cop lintock rd. 1d Hills Wach additional shee actors such as, but n	aritime Marine ( State Mi Zip Co ea Code810-949-450 ail acted by this project? X No y of easements or right-of-w Bloomfield Hill State MI. 48302 ats if necessary) ot limited to, alternative con	Const. Inc. ode 48079 00 p [] Yes vays. If multiple Ls mi. 48302 Zip Code 2 public code
<ul> <li>The applicant can be either the property owner or the personance of the applicant is a corporation, both the corporation and it's Applicant (individual or corporate name) Michael Scheid (</li> <li>Mailing Address 2581. McClintock rd., and Clintock rd., and Clintock</li></ul>	OWNER INFORMAT on or company that p s owner must provide ASSOC. Pres 48302-5217 9000 Diject is to be construe g the agent/contracted dresses, and telepho sociation esident) O ALTERNATIVES C on of an existing fano ninimize resource im boal land use regulati	ION roposes to under a written docur Agent/Contract (firm name and Address City St. Daytime Teleph Fax 810–36 cted and all proporto act on his of ne numbers.) Mailing Address 2581 MCC City Bloomfie ONSIDERED (A fuse, pacts. Include for ons and infrastro	nent authorizing the or contact person Ma 6820 Serenit Clair none Number with Ar 7–7788 E-ma rerty involved or impa or her behalf or a cop lintock rd. 1d Hills Wach additional shee actors such as, but n	aritime Marine ( State Mi Zip Co ea Code810-949-450 ail acted by this project? X No y of easements or right-of-w Bloomfield Hill State MI. 48302 ats if necessary) ot limited to, alternative con	Const. Inc. ode 48079 00 p [] Yes vays. If multiple Ls mi. 48302 Zip Code 2 public code
<ul> <li>The applicant can be either the property owner or the personant in the applicant is a corporation, both the corporation and it's Applicant (individual or corporate name) Michael Scheid (</li> <li>Mailing Address 2581. McClintock rd., see City Bloomfield Hills State Mi.Zip Code Daytime Telephone Number with Area Code 248–443–</li> <li>Fax 248–443–9001 E-mail Is the applicant the sole owner of all property on which this pro (If No, provide a letter signed by the property owner authorizin owners, please attach all property owners' names, mailing add Property Owner's Name (If different from applicant) Michael Scheid (As pr Daytime Telephone Number with Area Code 248–866–4855 cell</li> <li>PROPOSED PROJECT PURPOSE, INTENDED USE, AND The purpose must include any new development or expansise include a description of alternatives considered to avoid or m alternative project layout and design; alternative locations; locating; locations; locations; locating; locations; locations; lo</li></ul>	OWNER INFORMAT on or company that p s owner must provide ASSOC. Pres 48302-5217 9000 Diject is to be construe g the agent/contracted dresses, and telepho sociation esident) O ALTERNATIVES C on of an existing fano ninimize resource im boal land use regulati	ION roposes to under a written docur Agent/Contract (firm name and Address City St. Daytime Teleph Fax 810–36 cted and all proporto act on his of ne numbers.) Mailing Address 2581 MCC City Bloomfie ONSIDERED (A fuse, pacts. Include for ons and infrastro	nent authorizing the or contact person Ma 6820 Serenit Clair none Number with Ar 7–7788 E-ma rerty involved or impa or her behalf or a cop lintock rd. 1d Hills Wach additional shee actors such as, but n	aritime Marine ( State Mi Zip Co ea Code810-949-450 ail acted by this project? X No y of easements or right-of-w Bloomfield Hill State MI. 48302 ats if necessary) ot limited to, alternative con	Const. Inc. ode 48079 00 p [] Yes vays. If multiple Ls mi. 48302 Zip Code 2 public code
<ul> <li>The applicant can be either the property owner or the personant in the applicant is a corporation, both the corporation and it's Applicant (individual or corporate name) Michael Scheid (</li> <li>Mailing Address 2581. McClintock rd., and Clintock rd., and Clintok rd., and Clintok, and clintok rd., and clintok rd., and cli</li></ul>	OWNER INFORMAT on or company that p s owner must provide ASSOC. Pres 48302-5217 9000 Diject is to be construct dresses, and telepho sociation esident) O ALTERNATIVES C on of an existing fand ninimize resource im bocal land use regulati native construction m	ION roposes to under a written docur Agent/Contract (firm name and Address City St. Daytime Teleph Fax 810–36 cted and all proporto act on his of ne numbers.) Mailing Address 2581 MCC City Bloomfie ONSIDERED (A d use, pacts. Include for ons and infrastro-	nent authorizing the or contact person Ma 6820 Serenit Clair none Number with Ar 7–7788 E-ma rerty involved or impa or her behalf or a cop lintock rd. Id Hills Mach additional shee actors such as, but n ucture; and pertinent	aritime Marine ( State MiZip Ca ea Code810-949-450 ail acted by this project? (A No y of easements or right-of-w Bloomfield Hill State MI. 48302 ets if necessary) ot limited to, alternative com environmental and resource	Const. Inc. ode 48079 00 p [] Yes vays. If multiple Ls mi. 48302 Zip Code 2 public code
<ul> <li>The applicant can be either the property owner or the personant in the applicant is a corporation, both the corporation and it's Applicant (individual or corporate name) Michael Scheid (</li> <li>Mailing Address 2581. McClintock rd., see City Bloomfield Hills State Mi.Zip Code Daytime Telephone Number with Area Code 248–443–</li> <li>Fax 248–443–9001 E-mail Is the applicant the sole owner of all property on which this pro (If No, provide a letter signed by the property owner authorizin owners, please attach all property owners' names, mailing add Property Owner's Name (If different from applicant) Michael Scheid (As pr Daytime Telephone Number with Area Code 248–866–4855 cell</li> <li>PROPOSED PROJECT PURPOSE, INTENDED USE, AND The purpose must include any new development or expansise include a description of alternatives considered to avoid or m alternative project layout and design; alternative locations; locating; locations; locations; locating; locations; locations; lo</li></ul>	OWNER INFORMAT on or company that p s owner must provide ASSOC. Pres 48302-5217 9000 Diject is to be construct dresses, and telepho sociation esident) O ALTERNATIVES C on of an existing fand ninimize resource im bocal land use regulati native construction m	ION roposes to under a written docur Agent/Contract (firm name and Address City St. Daytime Teleph Fax 810–36 cted and all proporto act on his of ne numbers.) Mailing Address 2581 MCC City Bloomfie ONSIDERED (A d use, pacts. Include for ons and infrastro-	nent authorizing the or contact person Ma 6820 Serenit Clair none Number with Ar 7–7788 E-ma rerty involved or impa or her behalf or a cop lintock rd. Id Hills Mach additional shee actors such as, but n ucture; and pertinent	aritime Marine ( State MiZip Ca ea Code810-949-450 ail acted by this project? (A No y of easements or right-of-w Bloomfield Hill State MI. 48302 ets if necessary) ot limited to, alternative com environmental and resource	Const. Inc. ode 48079 00 p ] Yes vays. If multiple Ls mi. 48302 Zip Code 2 public code
<ul> <li>The applicant can be either the property owner or the personant in the applicant is a corporation, both the corporation and it's Applicant (individual or corporate name) Michael Scheid (</li> <li>Mailing Address 2581. McClintock rd., and Clintock rd., and Clintok rd., and Clintok, and clintok rd., and clintok rd., and cli</li></ul>	OWNER INFORMAT on or company that p s owner must provide ASSOC. Pres 48302-5217 9000 Diject is to be construct dresses, and telepho sociation esident) O ALTERNATIVES C on of an existing fand ninimize resource im bocal land use regulati native construction m	ION roposes to under a written docur Agent/Contract (firm name and Address City St. Daytime Teleph Fax 810–36 cted and all proporto act on his of ne numbers.) Mailing Address 2581 MCC City Bloomfie ONSIDERED (A d use, pacts. Include for ons and infrastro-	nent authorizing the or contact person Ma 6820 Serenit Clair none Number with Ar 7–7788 E-ma rerty involved or impa or her behalf or a cop lintock rd. Id Hills Mach additional shee actors such as, but n ucture; and pertinent	aritime Marine ( State MiZip Ca ea Code810-949-450 ail acted by this project? (A No y of easements or right-of-w Bloomfield Hill State MI. 48302 ets if necessary) ot limited to, alternative com environmental and resource	Const. Inc. ode 48079 00 p ] Yes vays. If multiple Ls mi. 48302 Zip Code 2 public code
The applicant can be either the property owner or the personant of the applicant is a corporation, both the corporation and it's Applicant (individual or corporate name) Michael Scheid (     Mailing Address 2581. McClintock rd.,      City Bloomfield Hills State Mi - Zip Code Daytime Telephone Number with Area Code 248-443-     Fax 248-443-9001 E-mail     Is the applicant the sole owner of all property on which this profile for the sole owner of all property owner authorizin owners, please attach all property owners' names, mailing address property Owner's Name (If different from applicant) Michael Scheid (As property Owner's Name (If different from applicant) Michael Scheid (As property Owner's Name (If different from applicant) Michael Scheid (As proposed project PURPOSE, INTENDED USE, AND     The purpose must include any new development or expansis     Include a description of alternatives considered to avoid or malternative project layout and design; alternative locations; loce For utility crossings, include both alternative routes and alternative routes and alternative project layout and design; alternative routes and alte	OWNER INFORMAT on or company that p s owner must provide ASSOC. Pres 48302-5217 9000 Diject is to be construct dresses, and telepho sociation esident) O ALTERNATIVES C on of an existing fand ninimize resource im bocal land use regulati native construction m	ION roposes to under a written docur Agent/Contract (firm name and Address City St. Daytime Teleph Fax 810–36 cted and all proporto act on his of ne numbers.) Mailing Address 2581 MCC City Bloomfie ONSIDERED (A d use, pacts. Include for ons and infrastro-	nent authorizing the or contact person Ma 6820 Serenit Clair none Number with Ar 7–7788 E-ma rerty involved or impa or her behalf or a cop lintock rd. Id Hills Mach additional shee actors such as, but n ucture; and pertinent	aritime Marine ( State MiZip Ca ea Code810-949-450 ail acted by this project? (A No y of easements or right-of-w Bloomfield Hill State MI. 48302 ets if necessary) ot limited to, alternative com environmental and resource	Const. Inc. ode 48079 00 p ] Yes vays. If multiple Ls mi. 48302 Zip Code 2 public code
<ul> <li>The applicant can be either the property owner or the personant in the applicant is a corporation, both the corporation and it's Applicant (individual or corporate name) Michael Scheid (</li> <li>Mailing Address 2581. McClintock rd., and Clintock rd., and Clintok rd., and Clintok, and clintok rd., and clintok rd., and cli</li></ul>	OWNER INFORMAT on or company that p s owner must provide ASSOC. Pres 48302-5217 9000 Diject is to be construct dresses, and telepho sociation esident) O ALTERNATIVES C on of an existing fand ninimize resource im bocal land use regulati native construction m	ION roposes to under a written docur Agent/Contract (firm name and Address City St. Daytime Teleph Fax 810–36 cted and all proporto act on his of ne numbers.) Mailing Address 2581 MCC City Bloomfie ONSIDERED (A d use, pacts. Include for ons and infrastro-	nent authorizing the or contact person Ma 6820 Serenit Clair none Number with Ar 7–7788 E-ma rerty involved or impa or her behalf or a cop lintock rd. Id Hills Mach additional shee actors such as, but n ucture; and pertinent	aritime Marine ( State MiZip Ca ea Code810-949-450 ail acted by this project? (A No y of easements or right-of-w Bloomfield Hill State MI. 48302 ets if necessary) ot limited to, alternative com environmental and resource	Const. Inc. ode 48079 00 p ] Yes vays. If multiple Ls mi. 48302 Zip Code 2 public code
<ul> <li>The applicant can be either the property owner or the personant in the applicant is a corporation, both the corporation and it's Applicant (individual or corporate name) Michael Scheid (</li> <li>Mailing Address 2581. McClintock rd., and Clintock rd., and Clintok rd., and Clintok, and clintok rd., and clintok rd., and cli</li></ul>	OWNER INFORMAT on or company that p s owner must provide ASSOC. Pres 48302-5217 9000 Diject is to be construct dresses, and telepho sociation esident) O ALTERNATIVES C on of an existing fand ninimize resource im bocal land use regulati native construction m	ION roposes to under a written docur Agent/Contract (firm name and Address City St. Daytime Teleph Fax 810–36 cted and all proporto act on his of ne numbers.) Mailing Address 2581 MCC City Bloomfie ONSIDERED (A d use, pacts. Include for ons and infrastro-	nent authorizing the or contact person Ma 6820 Serenit Clair none Number with Ar 7–7788 E-ma rerty involved or impa or her behalf or a cop lintock rd. Id Hills Mach additional shee actors such as, but n ucture; and pertinent	aritime Marine ( State MiZip Ca ea Code810-949-450 ail acted by this project? (A No y of easements or right-of-w Bloomfield Hill State MI. 48302 ets if necessary) ot limited to, alternative com environmental and resource	Const. Inc. ode 48079 00 p ] Yes vays. If multiple Ls mi. 48302 Zip Code 2 public code

.

12/14/01 17:29		
	3 12-14-01 Anthigan Depending of Environments AN INLAND LAKE OF STREAM OF A GREAT LAKE	NO.045 D02
US hims Cours of Engineers (USACE)	3 12-14-01 Raft	سانيو ميوامو ة مەربىر:
I PRUJECTS MPACTING WETLANDS OR FLOODPLAINS OR LOCATED ON	/ Nichigan Department of Environment	Harally Milton Dilla
In Check baces A through N that may be applicable to your project and provide the	AN INLANU LAKE OK BIKEAM ON A GREAT LAKE	
<ul> <li>If your project may allect wellands also complete Section 12. If your project may</li> </ul>	v impact regulated floortolains, step cremitate Section 13	
· Provide an overall ste plan show did existing lakes, streams, wellands, and other	water leatures; existing structures and the location of all propo	ised structures, lan
shange admittes and sovercarre and sedimentation control measures. Please r	eview sample drawings for guidance in completing site-specific	drawings for your preside
💷 On a Great Lake use (GLD 85 🗋 hur reyed 🗋 converted from observed still wa	ater elevation. On initiand waters [] NGVD 29 [] local delum	[] other
Observed water elevation (II) date of observation (M/D/Y)		<b></b>
A. FROJECTS REQUIRING FILL (See All Sample Drawings)	and at the third of the second	1 4 1 4 1 1 14
1 So To calculate volume in cobicly rids (or yth multiply the average length in feet Allach both plan and those section views to scale showing maximum and average		I DINUS DY 22
	· · · · · · · · · · · · · · · · · · ·	or culvert
	soatwell crib dock ci stroiment citege	or convent
Full nimensions (*)	Fill volume Maximum water	
length 275' willth 3' maximum depth 1'	(cuyd) 20 55 depth in Ni ares (1)	
	Will litter labore be use	
1) Appendic Liver fill Dipole stone Stand Digravel Diwood chips	[ other direction THET _ No ] Yes It Ye	e, (yp-9)
Source of clean III _ on sile, if un-site, show location on site plan	9:7 mmercial other, il other, allech description of location	
		•
Pill will extend leet into the water from the shoreline and upland	feel out of the wetter	
B. PROJECT3 REQUIRING DREDGING OR EXCAVATION (See All Sample D		
To colculate volume in or buy yards (ou yd), multiply the average length in teet		Civide by 37
<ul> <li>Allach both plan and cross-section versate scale showing maximum and aver The section of the section of</li></ul>	age drenge or excavation dimensions	
The applicant will be notified if sediment sampling will be required. (Chuck all that apply)	e or draining Jeawell, butknead, or revetment	Na
(Check an energing) (boat wellboat jaunch	e or draming Jeiswan, consideration of revolution	
	od and	••••
equit	ament for dredging mechanical.	
Hes proposed diredge material been tested for contaminants? No Yes (I	Ves, Blach lesing results)	
the for the second second second and the second sec	and a second	
Plas this same used been previously dredged? No Yes (If Yos, provide o If Yes, are you proposing to enlarge the previously dredged area No Yes		
Is long-term a sintenence drecturg planned? [ No ] Yes (If Yes, when and	how much?)	
1 C. PROJECTE REQUIRING RIPRAP (Sue Sample Drawings 2, 3, 8, 12, 14, 17,	22 and 23. Others may apply)	· ·
		/oluma
Figure water rars of the Shoreline OR Condinary high water mark		cu yd)
Riprap landw.tro u' the Stinceline OR ordinary high water mark langt		(oluma cu yo)
This initiation well with our or C county like wells many and	Criptin and Section 1.	
Type of norman lield stone i angular tock other		
	· · · · · · · · · · · · · · · · · · ·	
Wit Iller lebric be used under proposed nprep7 No Yes (Il Yes, lype)	ي المانينينيين من المانينينينينينينينينينينينينينينينينينيني	ر د به محمد شرک از از این
1 (). SHORE PROTECTION PROJECTS (See Sample Drawings 2, 3, and 17)	۲ میں ایک	• • • • •
(check all that apply) 🗋 noiop 📋 seawallibuikhead 🗌 rovoiment		• . *
1 1: DOCK - PIER - MOORING PILINGS (See Sample Drawing 10)		
Type Dopen pile Dilled Dotb	Seasonal slovelure? I No Yos	. • •
		· · · · ·
	Dimensions of nearest adjacent structures (ft) length	width
TIT. BOAT WELL (No Sample L'awing available)	ال المركز الم	
	p cliber	
Bost were once instants (in) length width Uspith	NUMBER OF COSTS	
	Dislances of Joal well	
	from adjacent property lines (II)	
[]] [], BOAT LAUNCII (No Semple Drawing Available)		• • •
/ ' chock all that apply) [] new [] existing [] public [] private [] commercial	Type of material [3] convertin []) wood [] stoint [] oth	₿ſ
		···· ·
Dvenil boal apoch digession, (1) length: 15' width: 10' depth: 4.5'	Boat launch dimensions (f) below ordinary high water mark length 12' width 10' depth 3.5'	
Distances of Jaunch	Number of Skit plan	
tran both property lines (II) 5' (E) approx, 72' (W)	skid piers 0 dinucisions (it) width leng	jih
II. ROAT HOIST (No Sample Urawing available)		
Check all that apply ( scasonar permanent ) cradie ) side lifter	other locale( un ]] seewall ded	bollomlands
I. BOARDWALKS AND DECKS IN WETLANDS ON FLOODPLAINS (See Samo	is Drawings 5 and 6)	
Noterik all that apply) 🖸 boantwoit 🛛 dock 门 wellands 🔘 floods	Nain Dupidwalli of deck is on D All E	akun
CALENT UN AIDT BDW/I CI COURTER I WALL COMPANY		

ę

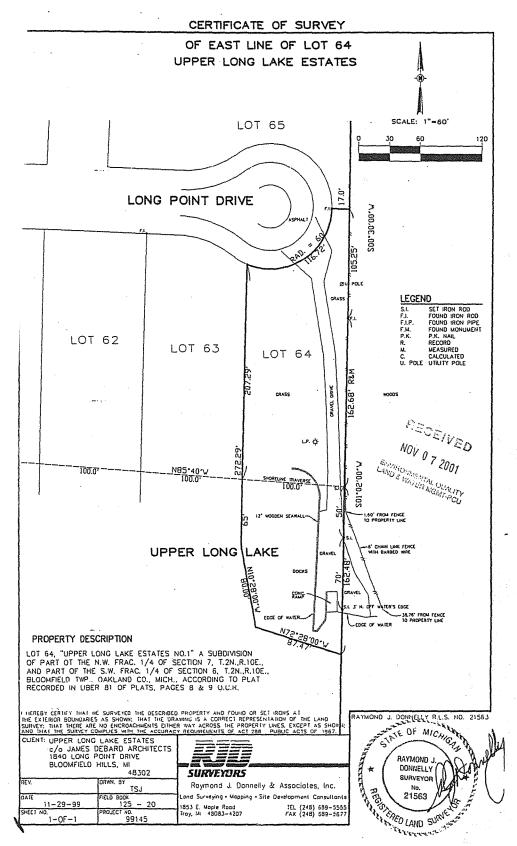
.

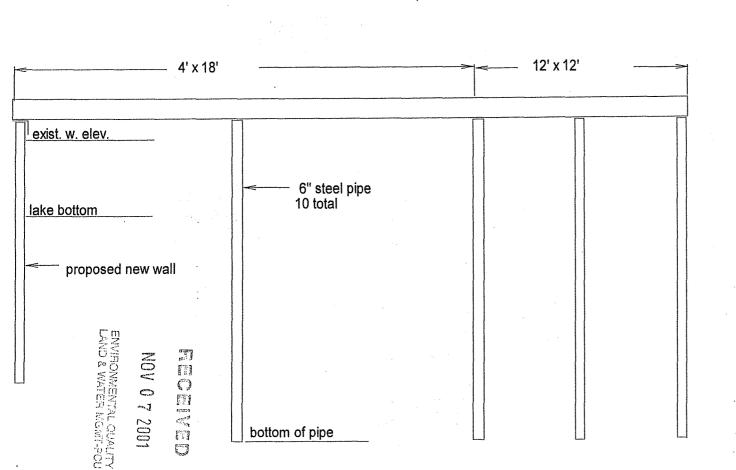


HICKORY RIDGE VILL CONDO .....

... 11

Continued on Page 114






PROPOSED DECK ON PILING SECTION

scale; 1/2" = 3'

APPLICANT: Michael Scheid WATERWAY; upper Long Lk. COUNTY: Oakland TWP: Bloomfield DRAWING BY: M.M.C.I. DATE: 10/13/01

## · · · ·



NOV 0 7 2001

ENVIRONMENTAL QUALITY LAND & WATER MGWT-PCU ρ • •

• • • • •

at rame her long lake n – s view Prost ramp in much my pluster in the second ·

# RECEIVED

NOV 0 7 2001

ENVIRONMENTAL QUALITY LAND & WATER MGMT-POU

### MEMORANDUM OF UNDERSTANDING BETWEEN UPPER LONG LAKE ESTATES CORPORATION AND THE UPPER LONG LAKE LAKE MANAGEMENT COMMITTEE RELATIVE TO WEED HARVESTING

1. For approximately 20 years, ULLE has allowed the Lake Management Committee to conduct weed harvesting through Lot 64 of Upper Long Lake Estate's Subdivision No. 1 ("Lot 64").

2. As a result of the past lake harvesting practices, the Lake Management Committee agreed on April 13, 2000 to pay up to \$10,000.00 for repairs to the seawall, road and launch site at Lot 64. This amount was increased on April 5, 2001 to an amount not to exceed \$60,000.00 in order to allow ULLE to reconfigure Lot 64 so that a new launch facility would be constructed. The reconfiguration shall be made in substantial accordance with the diagram and specifications attached hereto and incorporated herein, which plans have been reviewed by and are satisfactory to the Lake Management Committee and its current weed harvesting contractor (the "Project").

3. ULLE contemplates spending approximately \$140,000.00 for the Project plus receiving approximately \$10,000.00 in landscaping to be supplied by Turtle Lake Development. The Lake Management Committee shall pay ULLE 6/14 of all reconfiguration costs incurred by ULLE, up to a maximum of \$60,000.00, for the reconfiguration Project. The Lake Management Committee shall remit fund within fourteen working days of written requests by ULLE for payment by presentation of invoices for work performed by ULLE's contractors. For example, if ULLE incurs an invoice for road work in the amount of \$14,000.00, Lake Management Committee shall remit to ULLE the sum of \$6,000.00 within fourteen days of the written request for payment. Requests shall be delivered to Lake Management Committee, c/o Ron Cousineau, 1875 Long Point, Bloomfield Hills, Michigan 48302.

\$

On a yearly basis, ULLE shall grant the right of access to and from Lot 64 for the 4. .. purpose of allowing weed harvesting removal from Upper Long Lake between April and September of each calendar year and only during such reasonable times as are jointly established by ULLE and the Lake Management Committee. Upon completion of the Project, there shall be two launch facilities, and ULLE shall designate the facility from which weed harvesting shall occur and the other facility shall not be used for weed harvesting. Such access shall include the right to launch and retrieve weed harvesting water craft to and from Upper Long Lake and the temporary right to park during the day the necessary weed harvester, conveyor, dump (weed removal) vehicle and equipment vehicle upon Lot 64 in connection with such weed harvesting. Lot 64 shall not be used for overnight storage of any vehicles or equipment, other than one conveyor and no more than three vehicles (which shall not be automobiles). All other equipment, trailers and vehicles must be removed from the Subdivision, including the public roads. There shall be no more than three harvest periods over approximately 18 harvest working days. There shall be no harvest working days on weekends or holidays, and no weed harvesting equipment shall be stored on Lot 64 over a holiday without prior approval by ULLE.

5. The parties contemplate that the Lake Management Committee shall hire an independent contractor to perform such weed harvesting activities, which independent contractor must be approved by ULLE. The Lake Management Committee and its contractor shall use their best

1

(including, but are not limited to, Bloomfield Township or the Michigan Department of Environmental Quality), renders an opinion, orders, or judicially determines that the use of Lot 64 as defined by this Memorandum of Understanding or any future modifications thereof, or any activity under this Memorandum of Understanding may jeopardize any existing right, privilege, or ownership interest of any lot owner in Upper Long Lake Subdivision No. 1 or Upper Long Lake Subdivision;

then ULLE may suspend access to the Lake Management Committee. Notwithstanding the foregoing, in the event that the condition which permitted the suspension of, or the cessation of entering into, the Memorandum of Understanding is overturned, rescinded or otherwise removed, ULLE shall reinstate access to the Lake Management Committee for the purposes stated hereunder.

11. The Lake Management Committee shall, within thirty days of written request for reimbursement, pay ULLE for (i) thirty-three and one third (33 1/3%) percent of the total cost of the improvements and repairs to the driveway from the Long Point Road to the harvesting/launch pad, and (ii) fifty (50%) percent of the total cost of improvements and repairs to the seawall adjacent to the harvesting/launch pad, and (iii) seventy-five (75%) percent of the total cost of the improvements and repairs to the harvesting/launch pad.

12. At least once every 5 years, the Lake Management Committee shall diligently review through a consultant study (a) alternatives to weed harvesting for the lake and (b) alternative locations for weed harvesting.

13. Any year in which weed harvesting is conducted from Lot 64, the Lake Management Committee shall reimburse ULLE for all charges and assessments paid by ULLE to the Upper Long Lake Lake Board for Lot 64 pursuant to Special Assessment District 288.

14. Weed harvesting shall be allowed pursuant to this Memorandum of Understanding upon completion of the Project and payment of funds referenced in Paragraph 2 above and ULLE entering into an agreement with Turtle Lake Development LLC relative to a disputed portion of the real estate along the boundaries of the respective subdivisions and lake access for Turtle Lake Development condominium owners.

UPPER LONG LAKE LAKE MANAGEMENT COMMITTEE

£.

UMUU 3-23-02

by RON COUSINEAU, Chairperson

and STEVE GEORGE, Secretary

UPPER LONG LAKE ESTATES CORPORATION

SYDNEY REITER, President

MEMO5.DOC

Upper Long Lake - Lake Board (S.A.D. 288) Public Hearing: Confirmation of Assessment Roll May 6, 2003 Page 1

PRESENT: David Payne, Township Supervisor; Wilma Cotton, Township Clerk; Greg Jamian, County Commissioner, Ron Cousineau, Resident Representative

ABSENT: Gayle Murphy, Oakland County Drain Commission; DEQ Representative

David Payne called the Public Hearing to order at the Bloomfield Township Hall, 4200 Telegraph Road, stating the purpose of the hearing was to review and confirm the weed harvest assessment roll for Upper Long Lake.

Residents were notified of the meeting by first class mail. Seven residents were present.

David Payne introduced Board members.

Ron Cousineau, Resident Representative, explained that the 2001 assessment increase was for improvements to the boat launch and weed harvesting access site, Lot 64 in Upper Long Lake Estates. Construction was completed and the Heron Bay residents can use the site through a negotiated agreement with Victor International. The 2001 rate increase was approved by the Lake Board for a 2-year period and was due this year to be reduced to the 2000 rate as follows:

	2000	2001	2002	2003
1 Unit =	\$ 63.72	\$ 99.60 \$ 132.80	\$ 99.60	\$ 97.28
1.333 Units = 4 Units =	\$ 84.96 \$254.88	\$132.80 \$398.50	\$132.80 \$398.50	\$129.71 \$389.14

After working on the budget Mr. Cousineau recommended an increase from the 2000 rate for 2003 as shown above. The increase will allow for Upper Long Lake - Lake Board (S.A.D. 288) Public Hearing: Confirmation of Assessment Roll May 6, 2003 Page -2-

continuation of the three annual weed harvests as well as hiring a limnologist consultant to provide a study of the lake. A resident questioned whether the limnologist would study the "pea soup" (algae) problem. Ron advised the algae problem is evident has been attributed to the high levels of nutrients, fertilizers, septics, trees etc.

In addition to the limnologist, Ron recommends contracting with a professional company to perform water quality testing. Volunteers have performed the water quality testing in the past but it has proven to be a burden.

Mrs. Boehringer, resident at 1816 Long Lake Shores for 41 years, questioned who controls the weir. Resident and harvester, Robert Wittbold advised that he has the key to the weir and works with Roger Cobb, Ron Cousineau, and Dr. Cutler to determine water levels. They do their best to maintain the water levels on Upper Long, Lower Long and Forest Lakes within  $\frac{1}{2}$  inch. The water levels are currently very high but for the past 2 years the area has had little rain and water levels have been very low.

Traian Cojocaru, resident at 1880 Marie Circle for 25 years, objects to the special assessment saying that he doesn't use the lake. He inquired about a senior citizen rate. David Payne explained how the lake access adds to the value of his property.

It was also suggested that the Township require homeowners with septics to have periodic inspections of their septic tanks. Ron Cousineau suggested that whenever the ownership changes a septic inspection should be required by the Township. David Payne advised the County and Township have been working on an Ordinance regarding septic inspections. Upper Long Lake – Lake Board (S.A.D. 288) Public Hearing: Confirmation of Assessment Roll May 6, 2003 Page -3-

**MOTION WAS MADE** by Greg Jamian, supported by Ron Cousineau and unanimously approved to accept the 2003 budget as proposed for the weed control program in Upper Long Lake.

**MOTION WAS MADE** by Greg Jamian, supported by Ron Cousineau and unanimously supported to approve hiring a company to perform water quality testing approximately 5 times throughout the summer.

**MOTION WAS MADE** by Ron Cousineau, supported by Greg Jamian and unanimously approved to authorize hiring of a limnologist to study the Lake at a cost not to exceed \$5000.

**MOTION WAS MADE** by David Payne to set the due date for the special assessment for June 16, 2003. Motion was supported by Ron Cousineau and unanimously approved.

**MOTION WAS MADE** by David Payne, supported by Greg Jamian and unanimously approved to close the Public Hearing.

Meeting was adjourned at 4:35 P.M.

WILMA S. COTTON RECORDING SECRETARY

Year 2003 Plan	Situation	Plan
Weed Harvest Cuttings	Macrophytes dominant. Algae	Three harvests. ULLE lot 64 has been rebuilt and ready for harvesting this season. Funding for this modification
	periodically in lake, more in canals.	required an increase in assessments for two years (2002 and 2003). Harvesting dates May 14 – May 20, June 18 – June 25 and July 23 – July 30.
Selective Chemical Treatments	Canals and areas around docks need special attention.	Copper Sulfate for filamentous algae in canals, not green flagellate algae
	Harvesting will continue to be method	Weed treatment in areas where the harvester cannot cut.
	of choice for whole lake. No full lake chemical treatments	Monitor mixed feedback (pro vs. anti chemical). Subdivision contacts are: Tim Marx for ULLE, Jerry Eric for
	authorized.	the Shores, and Steve George for Mallard court canal.
Goose Roundup	Geese sometimes reach problem proportions.	Develop plan just in case we need to roundup geese. Egg shake program worked well last year.
Water Testing/consultant Study	Water quality studied in 2002 by FLOW, CLMP and West Bloomfield. We have high nutrient levels but low e-coli.	Continue to work with with FLOW group. Continue to be part of West Bloomfield study. Enroll in Michigan Lakes and Streams Cooperative Lake Monitoring Program (CLMP) testing program. Seek more e-coli volunteers. Hire water quality tester like Forest, Lower Long and Island lakes have done.
Zebra Mussel Testing	No verified sightings last year.	Monitor
Fishing	2001 study available from your subdivision rep. Good results	Monitor.
Safety	No issues reported	Periodic reminders by concerned boaters help keep it safe for everyone. Skiers to monitor power boating problems in fishing areas.
Improvements to ULLE launch site.	Completed. During low water levels, it was hard to launch and pull out boats.	2002 and 2003 assessments increased about 60% to cover expenses associated with the development of a dedicated harvesting site. Lake contribution not to exceed \$60,000. Increased assessments to last for two years. Last invoice expected to be about \$10,000.
Watershed lawn care	Distributed with fee notice	Be more proactive. Get a clear message out to all in watershed.
Lake access issues	Agreements have been reached for all residents to gain legal access to the lake.	Committee to continue to monitor issue.
Waterway between lakes	Waterway opened to original status. Sign made and posted.	Monitor. Find more permanent solution for sign that is vandal proof.
Watershed plan	Forest Lake Watershed committee meeting less frequently.	Keep active with FLOW because there are many water quality and educational benefit possibilities for our lake Investigate hiring a consultant per ULLE requirements in "Memo of Understanding"
Join MLSA	Only ULLE is a member.	Join as a group.
Pay SAD 288 Assessment	ULLE paid for lot 64	Per ULLE requirements in "Memo of Understanding".lake board is to pay

# Upper Long Lake Management Committee 2003 Plan

.

5° 6° - 5° 10

Year 2003 Plan	Description	Budget
Weed Harvest Cuttings	Three harvests	\$49,000
Selective Chemical	Copper Sulfate for filamentous algae in canals, not green	\$1,500
Treatments	flagellate algae	
	Weed treatment in areas where the harvester cannot cut	\$1,500
Goose Roundup	Egg shake program	\$300
Water Testing/consultant	FLOW	0
Study	CLMP	\$150
	E-coli volunteers	0
	West Bloomfield study	\$450
	Hire water quality tester	\$1,750
Zebra Mussel Testing	Monitor	0
Fishing	Monitor	0
Safety	Monitor	0
Improvements to ULLE	Pay last invoice (\$10,000.)	\$10,000
launch site.		
Watershed lawn care	Be more proactive	0
Lake access issues	Monitor	0
Waterway between lakes	Permanent solution for sign that is vandal proof.	\$200
Watershed plan	Hiring a consultant for watershed plan.	\$5,000
Join MLSA		\$150
Pay SAD 288	Pay SAD 288 Assessment	\$400
Assessment	2	
Rebuild SAD fund	Preferred fund level \$40,000, currently \$31,600.	\$8,400
TOTAL		\$78,800

# Upper Long Lake Management Committee 2003 Budget

Notes: My calculations of assessments are based on 810 units. One unit is the small assessment, 4 units is the full assessment.

Calculated assessment for \$78,800 budget: \$97.28 and \$389.14 Calculated assessment for \$70,000 budget: \$86.42 and \$345.68 (This assumes no rebuilding of SAD fund)

S N ....